HIGHWAYS ACT 1980 SECTION 31(6) PUBLIC RIGHTS OF WAY

Grange Estate - Footpath 16 crosses, Bridleways 6, 17, 1 cross;

Green Gateway – Footpath 19, 33, A4, A3 cross, Bridleway 23 abuts and crosses;

Shocott Spring - No Rights of Ways recorded on the Definitive Map.

DECLARATION

Statement under s. 31(6) Highways Act 1980

We, (Maston Vale Trust) being the owners of the above land as defined in s. 31(7), enclose by way of deposit with Bedford Borough Council a map whereon that land is shown in (orange transparency), and state that (the ways coloured green are admitted to have been dedicated as bridleways) (and) (the ways coloured pink are admitted to have been dedicated as footpaths) (but that) no (other) ways over the said land are admitted to have been dedicated as highways of any type.

Signed:

Dated: 29/05/2012

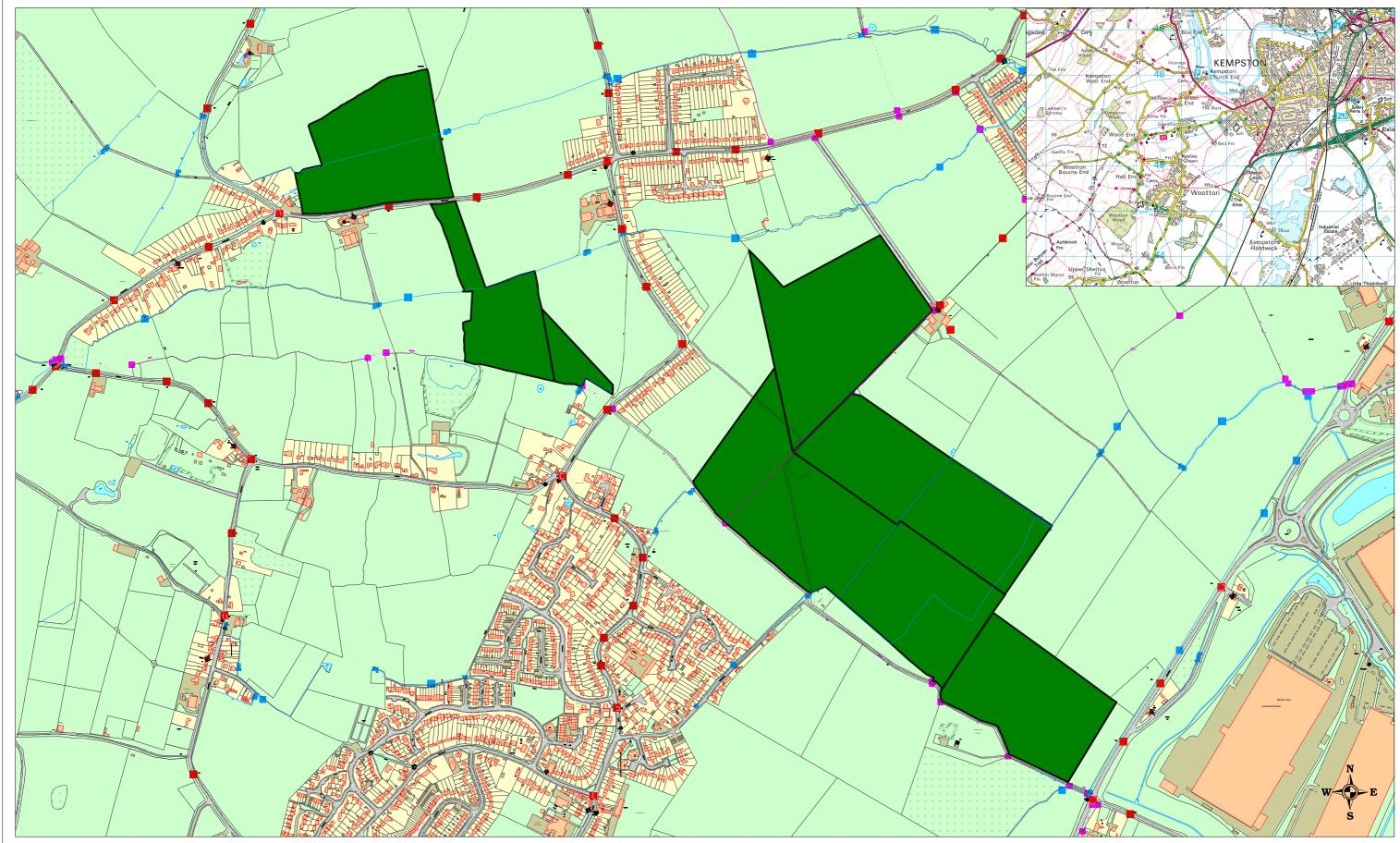
NB All of the landowners must sign the declaration.

* The term "carriageway" covers all routes with public vehicular rights, and thus includes county roads and the category of public right of way called Byways Open to All Traffic.

Marston Vale Trust Landholdings: s31 Deposit April 2012

Bedfords Green Gateway

Scale 1:8000

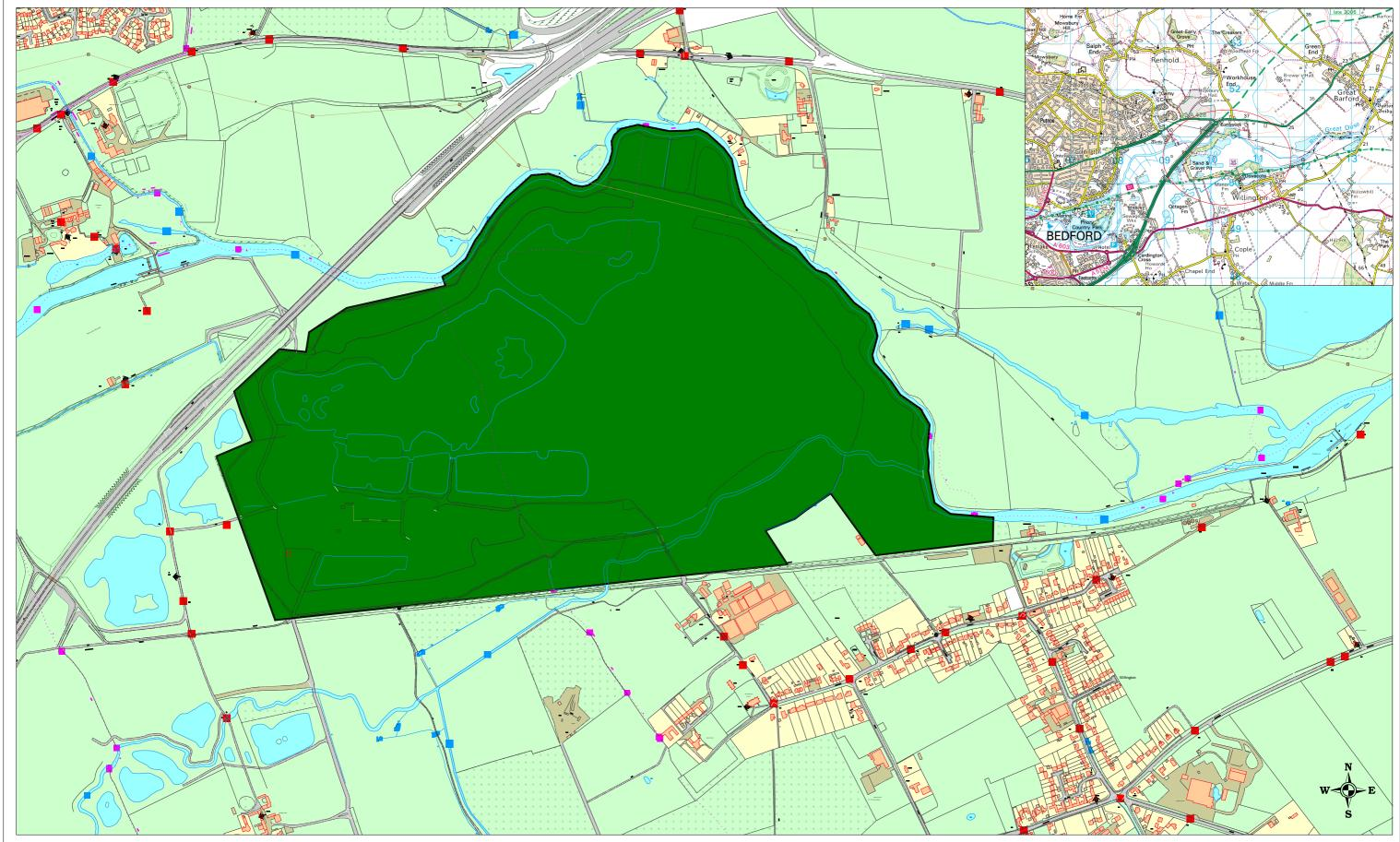


Produced by the Marston Vale Trust in delivery of the Forest of Marston Vale. Crown Copyright. All rights reserved. OS data used under licence from Bedford Borough Council, licence no. 100049028.



Marston Vale Trust Landholdings: s31 Deposit April 2012

The Grange Estate, Willington Scale 1:8000

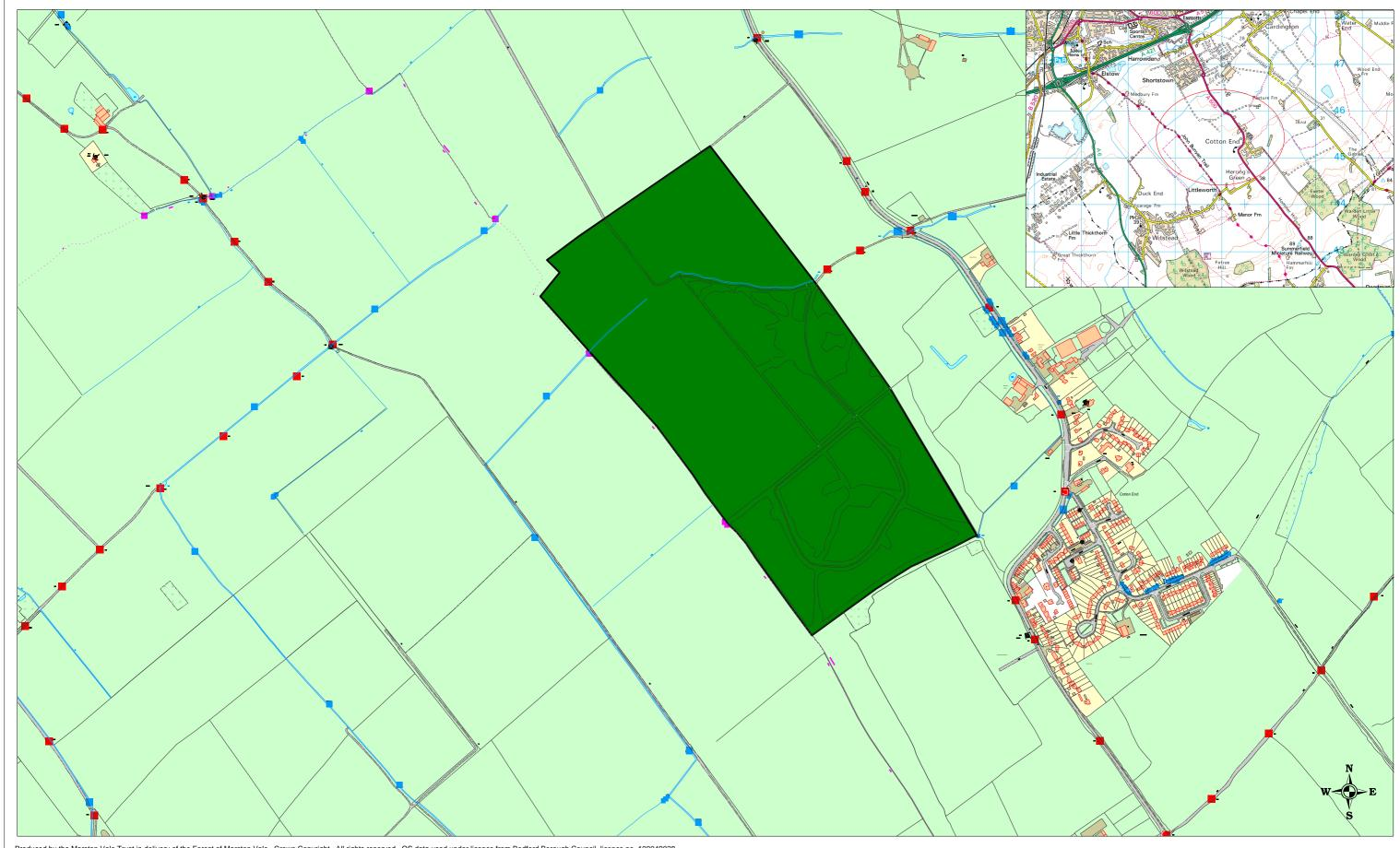


Produced by the Marston Vale Trust in delivery of the Forest of Marston Vale. Crown Copyright. All rights reserved. OS data used under licence from Bedford Borough Council, licence no. 100049028.



Marston Vale Trust Landholdings: s31 Deposit April 2012

Shocott Spring, Cotton End Scale 1:8000



Produced by the Marston Vale Trust in delivery of the Forest of Marston Vale. Crown Copyright. All rights reserved. OS data used under licence from Bedford Borough Council, licence no. 100049028.

